

The Late Holocene extinction of *Pinus sylvestris* in the western Cantabrian Range (Spain)

Juan M. Rubiales*, Ignacio García-Amorena, Salvia García Álvarez and Fernando Gómez Manzaneque

Departamento de Silvopascicultura, Escuela Técnica Superior de Ingenieros de Montes, Universidad Politécnica de Madrid, Madrid, Spain

ABSTRACT

Aim To reconstruct the historical biogeography of *Pinus sylvestris* in the Cantabrian Range (Iberian Peninsula) during the Holocene, and to consider the interactions between vegetation dynamics, climate change and the role of man in the present-day distribution of the species.

Location The study site is a mire (1300 m a.s.l.) at Vega de Viejos, on a south-facing slope of the western Cantabrian Range, Spain. The region's present-day landscape is almost treeless, with the exception of some patches of *Quercus pyrenaica* and a few copses of *Salix* and *Betula* along stream banks.

Methods Tree macrofossils from Vega de Viejos were studied by transmitted light and dark-field reflection microscopy; strobili were subjected to comparative morphological analyses. Two *Pinus* macrofossils were dated by conventional ¹⁴C methods.

Results The taxonomic accuracy achieved in the identification of the macrofossils provided new information regarding the Holocene history of *Pinus sylvestris* in this territory. Ninety-five cones of this species were identified; in fact, more than 80% of the 36 identified wood remains were of *Pinus* gr. *sylvestris*. Radiocarbon dating revealed that the forest to which the fossils belonged was present until at least 2170 ± 50 yr BP – its disappearance was therefore relatively recent.

Main conclusions *Pinus sylvestris* suffered long-term isolation, and after the Würm glacial period tended to migrate towards the east. In western Iberia, a temperate climate and autogenic succession favoured broadleaved taxa at the expense of *Pinus*. Late Holocene human disturbances may have further accelerated the decline of *P. sylvestris*; in the Cantabrian Range, only a few stands on southern slopes have persisted until the present day. The history of the capercaillie (*Tetrao urogallus*), a bird characteristic of pure or mixed Palaeartic coniferous forests, was almost certainly affected by the demise of these forests in this area. Cantabrian capercaillies are the only members of this species that live in purely deciduous forests, perhaps a recent adaptation to the regional extinction of pines. Today's *P. sylvestris* and capercaillie populations are now highly fragmented and their future, given the predictions of global climate change, is uncertain.

Keywords

Cantabrian mountains, extinction, historical biogeography, Holocene, Iberian Peninsula, macrofossils, megafossils, palaeoecology, *Pinus sylvestris, Tetrao urogallus*.

*Correspondence: Juan M. Rubiales, Departamento de Silvopascicultura, Escuela Técnica Superior de Ingenieros de Montes, Universidad Politécnica de Madrid, 28040 Madrid, Spain. E-mail: jm.rubiales@upm.es

1

INTRODUCTION

Few mountain ranges in southern Europe lack a welldeveloped belt of coniferous forest. The Cantabrian Range in the Iberian Peninsula is an exception. In the 19th century, Willkomm & Lange (1861), relying on Planellas-Giralt (1852) and Olazábal (1856), interpreted the small number of natural pine stands that existed in these mountains to be relictual.

Although Willkomm & Lange (1861) and Willkomm (1896) refer to Lugo (in Galicia) as being the westernmost limit of *Pinus sylvestris* L. in the Iberian Peninsula, the nearest natural stands of this species in the Cantabrian Range today lie at least 150 km to the east, at Lillo. The native character of these stands has been demonstrated (García Antón *et al.*, 1997). Sparse stands and individual trees have also survived around the headwaters of the Esla and Porma rivers (in the region of León, Spain), at Velilla del Río Carrión (Palencia), in the Serra do Gerês (in the Minho region of Portugal), and in the easternmost foothills of the Cantabrian Range (Ruiz Urrestarazu, 1989).

The Holocene (post-glacial) vegetation dynamics of the Cantabrian Range have been thoroughly studied using palynological and radiocarbon-dating methods (e.g. Menéndez Amor & Florschütz, 1963; Allen *et al.*, 1996; García Antón *et al.*, 1997; Muñoz Sobrino *et al.*, 1997, 2001, 2005, 2007), but some aspects of the history of the area's forests are not fully understood. Important questions remain regarding taxonomic resolution, altitudinal migrations, and the importance of climatic and anthropogenic factors on Holocene vegetation.

The accuracy of the identification of the macrofossils studied in this work, as well as the precision achieved regarding the origin of the palaeoecological signal help to improve our knowledge of the Late Quaternary history of *P. sylvestris* in the mountains of north-west Iberia. This paper documents the persistence of *P. sylvestris* stands in the western Cantabrian Range until at least 2170 \pm 50 yr BP.

STUDY AREA

The study site is at Vega de Viejos, in the Laciana area of the western Cantabrian Range (Fig. 1). This range marks the Mediterranean–Atlantic frontier in the northern Iberian Peninsula (Ozenda & Borel, 2000). Vega de Viejos lies on the southern slope of these mountains, 50 km to the east of border of the province of Lugo, at the headwaters of the River Sil.

This part of north-western Iberia is an area of transition between the oceanic climate of the coastal, northern slopes of the Cantabrian area, and the Mediterranean subcontinental climate of the southern slopes and Spain's Northern Plateau. As a result of this barrier effect, great asymmetry is seen in terms of precipitation and temperature gradients (as well as in seasonal temperature fluctuations). Precipitation is greater on the northern slopes than on the southern slopes, which have a rain shadow effect. Furthermore, the westerly oceanic winds render the western mountains more humid (greater rainfall, and less evapotranspiration).

The western mountains generally consist of Early Palaeozoic (Cambrian, Ordovician and Silurian) siliceous bedrock including slate, sandstone, schist, and quartzite. The site (altitude 1300 m, Lat: 42.8697, Long: -6.2326) is a fen located in a landform of fluvioglacial origin, where till sediments have been identified. Macrofossils were collected from an area of some $60,000 \text{ m}^2$, in a continuous peat–sand layer located 120– 150 cm below the soil surface. The sampled horizon had been exposed by drainage channels made in the peat.

Three shallow streams currently flow through this fen (those of Campo de la Vega, Gozapeiro and Troiquin). The dominant woody species at this site are *Erica tetralix* L., *Genista anglica* L., *Salix cantabrica* Rech. fil., and *S. atrocinerea* Brot. The surface of the fen is mostly dry and supports a grass-sedge vegetation with *Molinia caerulea* (L.) Moench, *Eriophorum latifolium* Hoppe, species of *Carex, Menyanthes trifoliata* L., and *Dactylorhyza* gr. *maculata* (L.) Soó. The vegetation

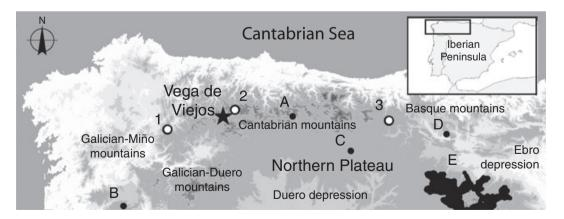


Figure 1 Location of Vega de Viejos (star) and other places mentioned in the text. Living stands of *Pinus sylvestris* are represented with capital letters (A, Pinar de Lillo and headwaters of Esla and Porma rivers; B, Serra do Gerês; C, Velilla del Río Carrión; D, Sierras de Arcena and Gorbea; E, marks the distribution of *P. sylvestris* in the Iberian Range), and the locations of three selected Holocene pollen sites are represented with numbers [1, Pozo do Carballal, 1330 m (Muñoz Sobrino *et al.*, 1997); 2, Lago de Ajo, 1570 m (Allen *et al.*, 1996); 3, Puertos de Riofrío, 1700 m (Menéndez Amor & Florschütz, 1963)]. See Fig. 4.

surrounding the site consists of scrub communities of *Genista* hispanica L., G. obtusiramea J. Gay ex Spach, Cytisus scoparius (L.) Link, Pterospartum tridentatum (L.) Willk. in Willk. & Lange, Calluna vulgaris (L.) Hull, Daboecia cantabrica (Huds.) K. Koch, and Halimium lasianthum (Lam.) Spach. The present-day landscape of the area is almost treeless, with the exception of a few patches of Quercus pyrenaica Wild. and a number of Salix L. and Betula L. copses along the banks of the streams.

MATERIALS AND METHODS

Preparation and identification of wood samples

Thirty-six woody macrofossils were collected from the fen (Table 1, Fig. 2). The majority of the wood samples were studied in thin section. These were prepared using a sliding microtome, and stained with safranin as described by Schweingrüber (1990). The resin content of the xylem in some samples hindered sectioning. To overcome this, they were immersed in different mixtures of water and alcohol until the desired quality was achieved. When poor preservation prevented analysis by standard procedures, the remains were studied using dark-field reflection microscopy. Identifications were made using keys of wood anatomy identification (Greguss, 1955; Jacquiot, 1955; Peraza, 1964; García & Guindeo, 1988; Schweingrüber, 1990, Vernet *et al.*, 2001), with particular attention being paid to the *Pinus* gr. *sylvestris* remains.

Identification of Pinus gr. sylvestris

This group includes the species *P. nigra* Arnold, *P. sylvestris* L. and *P. uncinata* Mill. ex Mirb, all of which occur in the north

Table 1 Identification and type of wood remains.

Sample no.	Macroremain type	Taxonomic identification
A01, C01, G01, H01, I01	Т	Pinus sylvestris
B08, B09, B10, C03, C04, C05, D01	В	Pinus gr. sylvestris
 B12, B13, B14, B15, B16, B17, B18, B19, B20, B21, B22, B23, C06, C07, C09, C10, C12, C13 	t	Pinus gr. sylvestris
C02	В	Betula gr. pendula/pubescens
C08	Т, В	Betula gr. pendula/pubescens
E01, F01	В	Salix tp. atrocinerea
C11, H02	Т	Salix tp. atrocinerea

Capital letters in the reference number of the sample indicate the place in the site (see Fig. 2) where macrofossils were found.

T, stump or trunk growing in a vertical position (concentric growth, section with pith);

B, branch that grew in a non-vertical position, or trunk from a tilted tree (reaction wood identified, eccentric ring growth); t, twigs, roots or small branches < 5 cm in diameter.

Extinction of Pinus sylvestris in the western Cantabrian Range

of the Iberian Peninsula today. Different authors have used different wood anatomical features to identify *P. sylvestris*, including:

(1) the nature of the early wood–late wood transition (Greguss, 1955; Jacquiot, 1955; García & Guindeo, 1988; Vernet *et al.*, 2001);

(2) the size and location of the resin canals in the annual rings (Greguss, 1955; Vernet *et al.*, 2001);

(3) the wall thickness of the epithelial cells lining the axial resin ducts (García & Guindeo, 1988);

(4) tooth distribution and shape in the radial tracheids (Greguss, 1955; García & Guindeo, 1988);

(5) the presence of intercalated radial tracheids (Jacquiot, 1955; Peraza, 1964); and

(6) the number and shape of the fenestriform pinoid pits in the cross-fields (Castellarnau, 1883; Greguss, 1955; Jacquiot, 1955; Peraza, 1964; García & Guindeo, 1988; Vernet *et al.*, 2001).

A detailed review of all the anatomical keys available was undertaken. Unfortunately, no consensus exists on which features are the most useful for the identification of *P. sylvestris*. One of the main reasons for this may lie in the origin (geographical and physiological) of the material described in each work. Therefore, the samples were compared with both modern P. gr. sylvestris wood from Iberia and other fossil samples, taking into account all the variables listed above. Many of the samples could not be identified to the species level since the above features did not match sufficiently well. Trunk samples from mature trees consistently showed the same characteristics. In well-preserved samples, two stable features reliably identified P. sylvestris (Fig. 3): (1) resin canals with thin-walled epithelial cells distinguish the species from P. uncinata (as suggested by García & Guindeo, 1988); and (2) transversal ray tracheids with concrescent tooth-shaped walls in early wood, occurring occasionally as reticulate thickenings, distinguish the species from P. nigra (as suggested by Greguss, 1955).

Identification of strobili

The identification of the cones was based on their morphological features and comparison with descriptions by Farjon (1984) and Franco (1986), and by comparison with modern and fossil specimens (Roig *et al.*, 1997; Alcalde *et al.*, 2000; Rubiales *et al.*, 2007).

Dating of samples

Conventional radiocarbon dates were obtained for two *P. sylvestris* macrofossils, namely a fossil pine cone and a fossil log (Table 2). Dates were calibrated using the CALIB 5.0 software (Stuiver & Reimer, 1993; version 5.0) with the IntCal04 data set (Reimer *et al.*, 2004), and rounded to the nearest 10 years for the sample with a standard deviation greater than 50 years. The intercept with 2 sigma (probability range at P = 0.95) is reported.



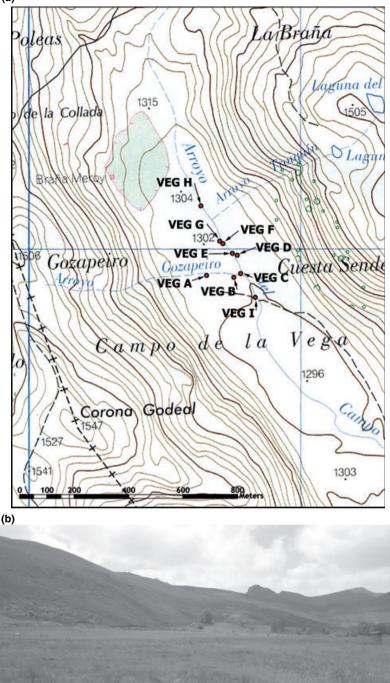


Figure 2 (a) Location of the sampling sites at Vega de Viejos. (b) View of Campo de la Vega (Vega de Viejos; 1300 m). The surrounding vegetation is dominated by shrub of broom (*Cytisus scoparius* (L.) Link) and other Leguminosae and Ericaceae species.

RESULTS

Wood remains

The majority of the wood samples collected were identified as branches, trunks or stumps of *Pinus* gr. *sylvestris*, some of which were still standing in the living position. Other fragments, belonging to small branches or roots of < 5 cm in diameter, were also studied. Table 1 shows the species identified. The anatomical and morphological features of the macrofossil

specimens enhance the identification that can be attained by pollen analysis. The specimens of *Betula* could not be identified to species level. Distinguishing between *B. pendula* and *B. pubescens* wood on the basis of anatomical features does not appear to be possible (Hellberg & Carcaillet, 2003).

Strobili

Cones showing sufficiently clear features to allow their identification shared similar characteristics: dimensions

Extinction of Pinus sylvestris in the western Cantabrian Range




Figure 3 (a) Transverse section of I01 (Pinus sylvestris L.): vascular longitudinal tissue made up of tracheids (homoxylous) with resin ducts lined by thin-walled secretory cells. (b) Radial section of I01 (P. sylvestris L.): cross-fields between parenchyma cells to tracheids with large, ovoid fenestriform pits. The ray tracheids show dentate walls. (c) Tangential section showing uniseriate/biseriate rays and resin canals in rays with thin-walled epithelial cells. (d) Cross-section of C02. Betula sp. scalariform perforation plates with up to 15 bars. (e) Cross-section of Salix sp. (sample F01). Detail of the large vessel-parenchyma pits (Pv-p). Heterogeneous rays with two types of parenchyma cells, erect (e) and procumbent (p). (f) Fossil cone identified as P. sylvestris L.

Table 2 Radiocarbon datings of two selected macroremains.

Reference	Laboratory identification number	Taxonomic identification	Type of remains	¹⁴ С age (уг вр)	Calibrated age (cal. yr BP) (2 sigma, $P = 0.95$)
C14	Beta-203119	Pinus sylvestris	Cone	2170 ± 50	2330 - 2010
I01	Beta-203120	Pinus sylvestris	Wood	2860 ± 60	3160 - 2840

Calibrated dates were obtained using CALIB version 5.0 software (Stuiver & Reimer, 1993) and the IntCal04 data set (Reimer et al., 2004).

2.5–5.5 × 2–4 cm, sessile or slightly stalked, ovoid and symmetrical when opened, conic-ovoid when closed, and a dull dark brown colour. The apophysis of the scales was flat or slightly curved and rhombic in shape; the umbo was muticous or minutely mucronate. The scales from the mid and upper zones of the cones (except those surrounding the stalk) provided the best clues for identification at the species level. Ninety-five cones corresponding to this description were identified as *P. sylvestris*; their features agree with those described by Farjon (1984) and Franco (1986). The poor state of preservation of the other 39 cones collected did not allow specific identification, although they looked similar to those of *P. sylvestris*. Some seeds were also retrieved; these were 3–4 mm long with a wing length of 11–14 mm.

Dating

Two samples (C14 and I01) were dated using conventional radiocarbon methods (Table 2). These datings provide Late Holocene dates for the *Pinus* trees in the area.

DISCUSSION

The new findings in the historical context of the pinewoods in north-west Iberia during the Late Quaternary

Vega de Viejos is the westernmost site in the Cantabrian Range at which Holocene *P. sylvestris* macroremains have been found; these remains reflect the extinction of a relic population of this species after 2170 ± 50^{14} C yr BP. These findings are consistent with other palaeoecological evidence that supports the existence of pinewoods in the area over long periods of the Quaternary.

The palaeobotanic record available for the last glacial cycle suggests that pinewoods were important during both the glacial and interglacial stages in the Iberian Peninsula (Badal *et al.*, 1994; Maldonado, 1994; Carrión, 2002; Gómez-Orellana *et al.*, 2007), thereby confirming the peninsula's role as a glacial refuge area.

In north-western Iberia, *P. sylvestris* appeared during the Würm III period (around 40,000 yr BP). Macrofossils of the species dating to the Late Pleistocene have been collected close to the Cantabrian mountains, but always at low- to midaltitudes (Alcalde *et al.*, 2003; Figueiral & Carcaillet, 2005; Uzquiano, 2005; García-Amorena *et al.*, 2007).

The Northern Plateau is home to a few sites where *P. sylvestris* might have been the protagonist of subsequent colonization between the late glacial period and the onset of the Holocene (14,000–8000 yr BP). It was probably a major component of forests in the western mountain ranges of the Iberian Peninsula (Menéndez Amor & Ortega, 1958; Menéndez Amor & Florschütz, 1961; Muñoz Sobrino *et al.*, 2001, 2004), on the foothills and mid-altitude plateaux of north-western Iberia (Muñoz Sobrino *et al.*, 1996; Alcalde *et al.*, 2000), in some Cantabrian coastal areas (Uzquiano, 1992), and in the lowlands of the Duero Basin (García Antón *et al.*, 1995; Franco-Múgica *et al.*, 2001; Figueiral & Carcaillet, 2005).

Ecological interactions: climate and soil

The onset of wetter, more temperate conditions at the beginning of the Holocene saw the expansion of mesophilous taxa, and promoted the early decline of pinewoods in north-western Iberia. In essence, this pattern of change is quite similar to that reported for the Iberian Central Range by Rubiales *et al.* (2007). In areas with an Atlantic climate (i.e. the western and northern slopes of the Cantabrian Range) the same kind of change (although more sudden) occurred earlier than in the Central Range mountain range. Deciduous taxa were able to compete successfully with the conifers established in the late-glacial, spreading rapidly westwards (see Fig. 4). The sites of Pozo do Carballal, (Muñoz Sobrino *et al.*, 1997), Las Lamas, (Maldonado, 1994) and Lago de Ajo (Allen *et al.*, 1996) all show this pattern of early succession.

Warmer temperatures probably allowed vertical migration of pines. They persisted over time when they reached mountain environments with a drier, more continental climate, for example on the inland (subcontinental) slopes of the Cantabrian Range. In addition, the regional persistence of *P. sylvestris* stands might be related to the longevity of the species and its capacity to persist on histosols and other soils with acidic humus layers. As well as their persistence in Vega de Viejos, pinewoods maintained their dominance during the Late Holocene on the eastern sites of Cevico Navero (Roig *et al.*, 1997), Lillo (García Antón *et al.*, 1997; Muñoz Sobrino *et al.*, 2005) and the headwaters of the Porma, Curueño and Esla rivers (Sánchez Hernando *et al.*, 1999) (Fig. 4).

Biotic interactions, human impact and pine survival

Abiotic factors such as climate and soil are not the only factors that should be considered when trying to understand Cantabrian post-glacial vegetation dynamics. Deforestation and erosion processes triggered by human activity also seem to have been crucial over historical time. However, resistance through inertia may also have influenced these dynamics. Once P. sylvestris became dominant, it would have tended to prevent the establishment of equally suitable or even potentially superior taxa. Established pine forests were 'playing at home' (the 'pre-emptive competition' effect sensu Hallam, 1987), and limited turnover by resisting invasion by hardwoods, which were favoured by the climate. Human activity may have destabilized this equilibrium, encouraging (with help from other factors) important changes in the landscape. Although the magnitude of this change probably varied widely depending on the region, the regression of highland forests at the end of the Holocene occurred all over the Iberian Peninsula. Changes in the frequency and severity of fires (of either human or climatic origin), grazing, tree felling and even agriculture may all have led to important disturbances with decisive effects on succession patterns. Fire-resilient communities and re-sprouters would have been favoured over P. sylvestris, which is much more sensitive to human disturbance. In the Cantabrian Range, the time of proliferation of Neolithic settlements matches that of forest decline. The first evidence of human activity appears around 5000 yr BP, although the majority of palynological sites record significant impact only after 2000 yr BP (which intensified over the last millennium) (Allen et al., 1996; García Antón et al., 1997; Muñoz Sobrino et al., 1997, 2007).

Long-term genetic consequences and relationships with *Tetrao urogallus*

The historical isolation model for P. sylvestris strongly agrees with data obtained from genetic studies. Its populations on the Iberian Northern Plateau and its peripheral mountain ranges show high haplotypic diversity and low among-population differentiation, consistent with recent (post-glacial) fragmentation (Robledo-Arnuncio et al., 2005). Both the palaeoecological record and simulations support the existence of glacial refugia for this species in the Iberian Peninsula (Benito et al., 2007; García-Amorena et al., 2007), but also in the Alps, on the Hungarian Plain, in the Danube area, and in the Italian and Balkan peninsulas (Cheddadi et al., 2006). The European distribution of the three haplotypes of P. sylvestris shows that their northward post-glacial expansion originated in refugia outside Iberia (Sinclair et al., 1999; Soranzo et al., 2000). In other words, during the last glacial cycle the Iberian populations underwent migration, expansion, retraction and

Extinction of Pinus sylvestris in the western Cantabrian Range




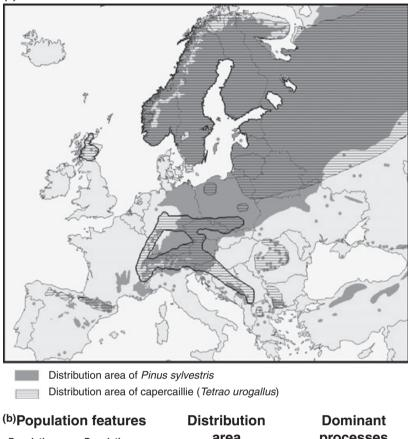
Figure 4 Fossil history of *Pinus* since the Last Glacial Maximum. The pollen percentages of *Pinus* at three selected sites along a west–east transect are shown. The palaeoecological evidence suggests a correspondence between the west–east climatic gradient (oceanicity/continentality) and the persistence of highland pinewoods. Stars represent the locations of the macroremains collected at Vega de Viejos; solid circles represent those at other sites for which references are included in the text.

extinction, but did not contribute to the Holocene recolonization beyond the Pyrenees.

The post-glacial changes in the distribution of *P. sylvestris* appear to be very similar to those experienced by the capercaillie (*Tetrao urogallus*), a bird symbolic of Eurasian coniferous forests. Phylogeographic studies involving mito-chondrial DNA from capercaillie feathers and faeces have shown that the Cantabrian populations are the most genetically distinct (and depauperate) in Europe; other populations, in contrast, seem to be very homogeneous (Duriez *et al.*, 2007; Rodríguez Muñoz *et al.*, 2007). Only the capercaillies of the Pyrenees, which may have experienced recent contact with, or isolation from, the Cantabrian populations, show genetic similarities with the latter. The available genetic data for the Iberian populations agree with their ancient fragmentation, revealing a trend in their distribution that parallels that of *P. sylvestris* (the dominant species of the capercaillie's habitat

over most of its current range in the Pyrenees and outside the Iberian Peninsula; Fig. 5). The capercaillie is a typical folivore of Palaeartic coniferous forests, and the majority of its populations feed almost exclusively on conifer needles for most of the year. However, in today's mountain environments of north-western Iberia, which are home mainly to shrub communities and hardwood forests, they have developed unique adaptations, changing their diet to make use of different resources depending on the site. During winter and spring they usually consume beech buds, holly leaves, ferns or heather instead of pine needles (Rodríguez & Obeso, 2000). Given the pattern of Holocene forest history, their diet probably changed only recently, when pine populations declined and were replaced by shrubs, oak stands (Quercus pyrenaica and Quercus petraea) and beech forests - the rapid expansion of which occurred only after c. 4000 yr BP in these mountains (Martínez Atienza & Morla, 1992; Magri et al., 2006).

(a)



processes area Population Population dynamics genetic structure Leading edge Long-distance dispersal Founder events Population growth Cold stress Continuous range Lineage mixing Intermixing zone Population stability Genetic drift à Local adaptation Drought stress Rear edge

Figure 5 (a) Distributions of *Pinus sylvestris* and *Tetrao urogallus*, from Mátyás *et al.* (2004) and Storch (2000). Besides being the main food resource of the capercaillie (*Tetrao urogallus*), *P. sylvestris* is the dominant taxon over most of its range. The Cantabrian Range is an exception, probably owing to the recent local decline and scarcity of the species. (b) The populations of both species show the typical genetic differentiation of rear-edge populations at low latitudes. Redrawn from Hampe & Petit (2005).

Implications for management and conservation

The palaeobotanic and genetic data available suggest that the persistence of rear-edge populations at the low-latitude margins is crucial in the long-term conservation of genetic diversity (Hampe & Petit, 2005). These populations do not have to be the source of long-distance post-glacial recolonizations (see Hewitt, 2000; Petit *et al.*, 2003) (as is the case for *P. sylvestris* and *T. urogallus*), but they maintain a valuable genetic resource, and have played a key role in the conservation of biodiversity over the Quaternary. These populations could be even more important if climate change reshuffles the geographic distribution of flora and fauna.

In today's Iberian Peninsula, *P. sylvestris* has its westernmost limit in the Serra do Gerês (Portugal) and Sierra de Gredos (Spain), and its southernmost in the Sierra Nevada and Sierra de Baza (Spain). The persistence of these stands is probably related to the longevity and resistance of the adult trees, as their ability to regenerate seems to be severely reduced. These populations are highly fragmented, and several studies have already pointed out their biological decline as a result of climatic, biotic, and anthropogenic factors (Hódar *et al.*, 2003; Castro *et al.*, 2004; Rubiales *et al.*, 2007). In north-western Iberia the stands at Lillo and Velilla del Río Carrión seem to be the only viable populations with any mid-term chance of survival.

The capacity of P. sylvestris to persist in marginal stands remains uncertain. Certainly, the longevity of the individuals may, to some extent, make up for their low reproductive ability, allowing stands to endure long periods without recruitment (García & Zamora, 2003). Furthermore, the heterogeneity of Iberian environments, which allowed the existence of refugia, guarantees the availability of potential niches for the species without the need for long-distance migration - although these may already be occupied. However, simulations restrict the potential area of the species in Iberia to a few enclaves under the scenarios of climate change projected by the Intergovernmental Panel on Climate Change (IPCC) (Benito et al., in press). Thus, the extinction of its populations at the regional scale is very possible - the same has been noted for numerous species worldwide (Thomas et al., 2004). Conservation strategies are therefore urgently needed to detect valuable stands, and measures should be adopted (taking into account the influence of man) to monitor the population dynamics of this species.

ACKNOWLEDGEMENTS

Carlos Morla not only assisted us during fieldwork, but also worked with us in all aspects of this study. We express our gratitude to him for his encouragement and his helpful comments, which greatly improved our discussion. Juan Carlos Moreno (UAM) also assisted with fieldwork, and Luis García Esteban and Francisco Masedo (UPM) provided guidance on wood identification. We thank Rafael Escribano and Ma Paz Aramburu (UPM) for help in locating the study site, and for putting us in contact with Macario Fernández, the owner of the land where the macrofossils were collected. Macario kindly permitted access for field sampling. Adrian Burton and John Birks corrected the English. We are also grateful to José Carrión, Pim van der Knaap and John Birks for their constructive comments. This research was partially funded by the Spanish Ministerio de Educación y Ciencia (projects CGL2004-00048 and CGL-2006-02956-BOS).

REFERENCES

- Alcalde, C., García-Amorena, I., Gómez, F., Maldonado, J., Morla, C. & Postigo, J.M. (2000) Estudio de los macrorrestos vegetales del yacimiento de Lomilla (Aguilar de Campoo, Palencia, Spain). *Anales del Jardín Botánico de Madrid*, **59**, 101–112.
- Alcalde, C., Gómez Manzaneque, F., Postigo, J.M., Sanz, E. & Menéndez-Pidal, I. (2003) *Pinus sylvestris* L. en el Pleistoceno superior del Duero (Vega Cintora, Soria, España). *Cuaternario y Geomorfología*, **17**, 21–28.
- Allen, J.R.M., Huntley, B. & Watts, W.A. (1996) The vegetation and climate of northwest Iberian over the last 14000 yr. *Journal of Quaternary Science*, 11, 125–147.
- Badal, E., Bernabeu, J. & Vernet, J.L. (1994) Vegetation changes and human action from the Neolithic to the Bronze

Extinction of Pinus sylvestris in the western Cantabrian Range

Age (7000–4000 B.P.) in Alicante, Spain, based on charcoal analysis. *Vegetation History and Archaeobotany*, **3**, 155–166.

- Benito, M., Sánchez, R. & Sainz, H. (2007) Predictive modelling of tree species distributions on the Iberian Peninsula during the Last Glacial Maximum and mid-Holocene. *Ecography*, **30**, 120–134.
- Benito, M., Sánchez, R. & Sainz, H. (in press) The evolution of the *Pinus sylvestris* L. area in the Iberian Peninsula from the last maximum glacial (21000BP) to 2100 under climate change. *The Holocene*.
- Carrión, J.S. (2002) Patterns and processes of Late Quaternary environmental change in a montane region of southwestern Europe. *Quaternary Science Reviews*, **21**, 2047–2066.
- Castellarnau, J.M. (1883) Estudio micrográfico de la madera de las coníferas españolas y especialmente del género *Pinus*. *Anales de la Sociedad Española de Historia Natural*, **12**, 131– 219.
- Castro, J., Zamora, R., Hodar, J.A. & Gómez, J.M. (2004) Seedling establishment of a boreal tree species (*Pinus syl*vestris) at its southernmost distribution limit: consequences of being in a marginal Mediterranean habitat. *Journal of Ecology*, **92**, 266–277.
- Cheddadi, R., Vendramin, G.G., Litt, T., François, L., Kageyama, M., Lorentz, S., Laurent, J.M., de Beaulieu, J.L., Sadori, L., Jost, A. & Lund, D. (2006) Imprints of glacial refugia in the modern genetic diversity of *Pinus sylvestris*. *Global Ecology and Biogeography*, **15**, 271–282.
- Duriez, O., Sachet, J.M., Ménoni, E., Pidancier, N., Miquel, C. & Taberlet, P. (2007) Phylogeography of the capercaillie in Eurasia: what is the conservation status in the Pyrenees and Cantabrian Mounts? *Conservation Genetics*, **8**, 513–526.
- Farjon, A. (1984) *Pines: drawings and descriptions of the genus.*E. J. Brill and W. Backhuys, Leiden.
- Figueiral, I. & Carcaillet, C. (2005) A review of Late Pleistocene and Holocene biogeography of highland Mediterranean pines (*Pinus* type *sylvestris*) in Portugal, based on wood charcoal. *Quaternary Science Reviews*, **24**, 2466–2476.
- Franco, J.A. (1986) Pinus L. Flora Iberica. Vol. 1. Lycopodiaceae–Papaveraceae (ed. by S. Castroviejo, M. Laínz, G. López, P. Montserrat, F. Muñoz, J. Paíva and L. Villar), pp. 168–174. Real Jardín Botánico, CSIC, Madrid.
- Franco-Múgica, F., García-Antón, M., Maldonado, J., Morla, C. & Sainz, H. (2001) The Holocene history of *Pinus* forests in the Spanish Northern Meseta. *The Holocene*, **11**, 343–358.
- García Antón, M., Franco, F., Maldonado, J., Morla, C. & Sainz, H. (1995) Una secuencia polínica en Quintana Redonda (Soria). Evolución holocena del tapiz vegetal en el Sistema Ibérico septentrional. Anales del Jardín Botánico de Madrid, 52, 187–195.
- García Antón, M., Franco, F., Maldonado, J., Morla, C. & Sainz, H. (1997) New data concerning the evolution of the vegetation in the Lillo pinewood (León, Spain). *Journal of Biogeography*, 24, 929–934.
- García, L. & Guindeo, A. (1988) Anatomía e identificación de las maderas de coníferas españolas. AITIM, Madrid.

- García, D. & Zamora, R. (2003) Persistence, multiple demographic strategies and conservation in long-lived Mediterranean plants. *Journal of Vegetation Science*, **14**, 921–926.
- García-Amorena, I., Gómez Manzaneque, F., Rubiales, J.M., Granja, H.M., Soares de Carvalho, G. & Morla, C. (2007) The Late Quaternary coastal forests of western Iberia; a study of their macroremains. *Palaeogeography, Palaeoclimatology, Palaeoecology*, **254**, 448–461.
- Gómez-Orellana, L., Ramil Rego, P. & Muñoz Sobrino, C. (2007) The Würm in NW Iberia, a pollen record from Area Longa (Galicia). *Quaternary Research*, **67**, 438–452.
- Greguss, P. (1955) *Identification of living gymnosperms on the basis of xylotomy*. Akademiai Kiadó, Budapest.
- Hallam, A. (1987) Radiations and extinctions in relation to environmental change in the marine Lower Jurassic of northwest Europe. *Paleobiology*, **13**, 152–168.
- Hampe, A. & Petit, R.J. (2005) Conserving biodiversity under climate change: the rear edge matters. *Ecology Letters*, 8, 461–467.
- Hellberg, E. & Carcaillet, C. (2003) Wood anatomy of West European *Betula*: quantitative descriptions and applications for routine identification in paleoecological studies. *Écoscience*, **10**, 370–379.
- Hewitt, G.M. (2000) The genetic legacy of the ice ages. *Nature*, **405**, 907–913.
- Hódar, J.A., Castro, J. & Zamora, R. (2003) Pine processionary caterpillar *Thaumetopoea pityocampa* as a new threat for relict Mediterranean Scots pine forests under climatic warming. *Biological Conservation*, **110**, 123–129.
- Jacquiot, C. (1955) *Atlas d'anatomie des bois des conifères.* Centre Technique du Bois, Paris.
- Magri, D., Vendramin, G.G., Comps, B., Dupanloup, I., Geburek, T., Gomory, D., Latalowa, M., Litt, T., Paule, L., Roure, J.M., van der Knaap, W.O., Petit, R.J. & de Beaulieu, J.L. (2006) A new scenario for the Quaternary history of European beech populations: palaeobotanical evidence and genetic consequences. *New Phytologist*, **171**, 199–221.
- Maldonado, F.J. (1994) *Evolución tardiglaciar y holocena de los macizos del Noroeste Peninsular*. PhD Thesis, Escuela Técnica Superior de Ingenieros de Montes, Universidad Politécnica de Madrid, Madrid.
- Martínez Atienza, F. & Morla, C. (1992) Aproximación a la paleocorología holocena de *Fagus* en la Península Ibérica a través de datos paleopolínicos. *Investigación Agraria: Sistemas y Recursos Forestales*, **1**, 135–145.
- Mátyás, C., Ackzell, L. & Samuel, C.J.A. (2004) EUFORGEN technical guidelines for genetic conservation and use for Scots pine (Pinus sylvestris). International Plant Genetic Resources Institute, Rome.
- Menéndez Amor, J. & Florschütz, F. (1961) Contribución al conocimiento de la historia de la vegetación en España durante el Cuaternario. Resultado del análisis palinológico de algunas series de muestras de turba, arcilla y otros sedimentos en los alrededores de I. Puebla de Sanabria (Zamora). Estudios Geológicos, 17, 83–99.

- Menéndez Amor, J. & Florschütz, F. (1963) Sur les éléments steppiques dans la végétation quatemaire de l'Espagne. *Boletín de la Real Sociedad Española de Historia Natural* (Secc. Geol.), **61**, 121–133.
- Menéndez Amor, J. & Ortega, M.T. (1958) Determinación de las especies de *Pinus* que en los alrededores de Puebla de Sanabria (Zamora) vivieron a lo largo del Tardiglaciar y Holoceno. *Anales Asociación Española para el Progreso de las Ciencias*, **23**, 606–626.
- Muñoz Sobrino, C., Ramil Rego, P., Delibes De Castro, G. & Rojo Guerra, M. (1996) Datos paleobotánicos sobre la Turbera de La Piedra (Páramo de Tozo, Burgos). *Biogeografía Pleistoceno-Holocena de la Península Ibérica* (ed. by P. Ramil Rego, C. Fernández Rodríguez and M. Rodríguez Guitián), pp. 149–162. Xunta de Galicia, Santiago de Compostela.
- Muñoz Sobrino, C., Ramil-Rego, P. & Rodríguez Guitian, M. (1997) Upland vegetation in the north-west Iberian peninsula after the last glaciation: forest history and deforestation dynamics. *Vegetation History and Archaeobotany*, **6**, 215–233.
- Muñoz Sobrino, C., Ramil-Rego, P. & Rodríguez Guitian, M. (2001) Vegetation in the mountains of northwest Iberia during the last glacial-interglacial transition. *Vegetation History and Archaeobotany*, **10**, 7–21.
- Muñoz Sobrino, C., Ramil-Rego, P. & Rodríguez Guitian, M. (2004) Vegetation of the Lago de Sanabria area (NW Iberia) since the end of the Pleistocene: a palaeoecological reconstruction on the basis of two new pollen sequences. *Vegetation History and Archaeobotany*, **13**, 1–21.
- Muñoz Sobrino, C., Ramil-Rego, P. & Gómez-Orellana, L. (2005) Palynological data about major Holocene climatic events in NW Iberia. *Boreas*, 34, 381–400.
- Muñoz Sobrino, C., Ramil-Rego, P. & Gómez Orellana, L. (2007) Late Würm and early Holocene in the mountains of northwest Iberia: biostratigraphy, chronology and tree colonization. *Vegetation History and Archaeobotany*, 16, 223– 240.
- Olazábal, L. (1856) *Suelo, clima, cultivo agrario y forestal en la provincia de Vizcaya*. Memorias de la Academia de Ciencias, Tomo IV, Madrid.
- Ozenda, P. & Borel, J.L. (2000) An ecological map of Europe: why and how? *Comptes Rendus de la Academie des Sciences de Paris, Sciences de la vie/Life Sciences*, **323**, 983– 994.
- Peraza, C. (1964) Estudio de las maderas de coníferas españolas y de la zona norte de Marruecos. Ministerio de Agricultura. Instituto Forestal de Investigaciones y Experiencias, Madrid.
- Petit, R.J., Aguinagalde, I., de Beaulieu, J.L., Bittkau, C., Brewer, S., Cheddadi, R., Ennos, R., Fineschi, S., Grivet, D., Lascoux, M., Mohanty, A., Müller-Starck, G., Demesure-Musch, B., Palmé, A., Martín, J.P., Rendell, S. & Vendramin, G.G. (2003) Glacial refugia: hotspots but not melting pots of genetic diversity. *Science*, **300**, 1563–1565.
- Planellas-Giralt, J. (1852) Ensayo de una flora fanerogámica Gallega. Santiago de Compostela.

- Reimer, P., Baillie, M., Bard, E., Bayliss, A., Beck, J., Bertrand, C., Blackwell, P., Buck, C.E., Burr, G., Cutler, K., Damon, P., Edwards, R., Fairbanks, R., Friedrich, M., Guilderson, T., Hughen, K., Kromer, B., McCormac, F., Manning, S., Bronk Ramsey, C., Reimer, R., Remmele, S., Southon, J., Stuiver, M., Talamo, S., Taylor, F., van der Plicht, J. & Weyhenmeyer, C. (2004) IntCal04 Terrestrial radiocarbon age calibration, 0–26 cal kyr BP. *Radiocarbon*, 46, 1029–1058.
- Robledo-Arnuncio, J.J., Collada, C., Alía, R. & Gil, L. (2005) Genetic structure of montane isolates of *Pinus sylvestris* L. in a Mediterranean refugial area. *Journal of Biogeography*, **32**, 595–605.
- Rodríguez Muñoz, R., Mirol, P.M., Segelbacher, G., Fernández, A. & Tregenza, T. (2007) Genetic differentiation of an endangered capercaillie (*Tetrao urogallus*) population at the Southern edge of the species range. *Conservation Genetics*, 8, 659–670.
- Rodríguez, A.E. & Obeso, J.R. (2000) Diet of the Cantabrian capercaillie: geographic variation and energetic content. *Ardeola*, **47**, 77–83.
- Roig, S., Gómez Manzaneque, F., Masedo, F., Morla, C. & Sánchez, L.J. (1997) Estudio paleobotánico de estróbilos y maderas subfósiles holocenas en el yacimiento de Cevico Navero (Palencia, España). Anales del Jardín Botánico de Madrid, 55, 111–123.
- Rubiales, J.M., García-Amorena, I., Génova, M., Gómez Manzaneque, F. & Morla, C. (2007) The Holocene history of highland pine forests in a submediterranean mountain: the case of Gredos mountain range (Iberian Central range, Spain). *Quaternary Science Reviews*, 26, 1759–1770.
- Ruiz Urrestarazu, M.M. (1989) Pinares-reliquia en el monte Gorbea. Sustrai, 14, 66–67.
- Sánchez Hernando, L.J., Gómez Manzaneque, F., Masedo, F., Morla, C. & del Nido, J. (1999) Identificación de macrorrestos vegetales holocenos en las cuencas altas de los ríos Porma, Curueño y Esla (León, España). *Boletín de la Real Sociedad Española de Historia Natural (Secc. Biol.)*, **95**, 31–42.
- Schweingrüber, F. (1990) Anatomy of European woods. WSL/ FNP, Paul Haupt Berne & Stuttgart Publishers, Stuttgart.
- Sinclair, W.T., Morman, J.D. & Ennos, R.A. (1999) The postglacial history of Scots pine (*Pinus sylvestris* L.) in western Europe: evidence from mitochondrial DNA variation. *Molecular Ecology*, 8, 83–88.
- Soranzo, N., Alia, R., Provan, J. & Powell, W. (2000) Patterns of variation at a mitochondrial sequence-tagged-site locus provides new insights into the postglacial history of European *Pinus sylvestris* populations. *Molecular Ecology*, 9, 1205–1211.
- Storch, I. (2000) Grouse Status Survey and Conservation Action Plan 2000–2004. WPA/BirdLife/SSC Grouse Specialist Group. IUCN, Gland, Switzerland and Cambridge; and The World Pheasant Association, Reading.
- Stuiver, M. & Reimer, P.J. (1993) Extended ¹⁴C database and revised CALIB radiocarbon calibration program. *Radiocar*-

bon, **35**, 215–230. CALIB 5.0 radiocarbon calibration program: http://radiocarbon.pa.qub.ac.uk/calib/

Extinction of Pinus sylvestris in the western Cantabrian Range

- Thomas, C.D., Cameron, A., Green, R.E., Bakkenes, M., Beaumont, L.J., Collingham, Y.C., Erasmus, B.F.N., Ferreira de Siqueira, M., Grainger, A., Hannah, L., Hughes, L., Huntley, B., van Jaarsveld, A.S., Midgley, G.F., Miles, L., Ortega-Huerta, M.A., Peterson, A.T., Phillips, O.L. & Williams, S.E. (2004) Extinction risk from climate change. *Nature*, **427**, 145–148.
- Uzquiano, P. (1992) The late glacial/postglacial transition in the Cantabrian Cordillera (Asturias and Cantabria, Spain) based on charcoal analysis. *Palaios*, **7**, 540–547.
- Uzquiano, P. (2005) El registro antracológico durante la transición Musteriense-Paleolítico Superior Inicial. Vegetación, paleoambiente y modos de vida alrededor del fuego. *Museo de Altamira. Monografías*, **20**, 255–274.
- Vernet, J.L., Ogererau, P., Figueireal, I., Machado Yanes, C. & Uzquiano, P. (2001) Guide d'identification des charbons de bois préhistoriques et récents. Sud-ouest de l'Europe: France, Péninsule ibérique et Iles Canaries. CNRS Editions, Paris.
- Willkomm, H.M. (1896) *Grundzüge der Pflanzenverbreitung auf der iberischen Halbinsel*. Verlag von Wilhelm Engelmann, Leipzig.
- Willkomm, H.M. & Lange, J.M.C. (1861) Prodromus florae hispanicae seu synopsis methodica omnium plantarum in Hispania sponte nascentium vel frequentius cultarum quae innotuerunt, Vol. I. Stuttgart.

BIOSKETCHES

Juan Manuel Rubiales, a PhD student, works as a technician at the Botany Laboratory, Universidad Politécnica de Madrid. His research focuses on the long-term forest dynamics of Mediterranean ecosystems and its relationship with environmental changes.

Ignacio García-Amorena is an assistant lecturer in botany and geobotany at the Universidad Politécnica de Madrid. His interests are climate change and plant responses, and the Quaternary history of vegetation in the Iberian peninsula.

Salvia García is a PhD student at the Universidad Poltécnica de Madrid. Her research interests include the taxonomic value and palaeoecological significance of *Pinus* needles.

Fernando Gómez Manzaneque is a lecturer in botany and geobotany at the Universidad Politécnica de Madrid. His research interests include Cenozoic palaeoecology, forest biogeography and Iberian flora.

Editor: John Birks